

# FISH LAKE...AGAIN



Joe Foy National Campaign Director. Wilderness Committee

he lands of the Tsilhqot'in Nation are rich in history, natural beauty and abundance. Situated on the Chilcotin Plateau west of the town of Williams Lake, BC, the Tsilhqot'in Nation's boundaries encompass a wide range of forests, rivers, lakes and grasslands stretching from the Fraser River all the way to the soaring peaks




Photo: Fishing for salmon in Tsilhqot'in territory. Fish Lake, and the streams and wetlands surrounding it, flow into Fish Creek, then into the salmon rivers of Taseko, Chilko, Chilcotin and then into the mightiest salmon river of them all - the Fraser. The Tsilhqot'in have deep concerns that toxic effects that seep from the proposed mine site could damage the salmon fishery (Gary Fiegehen).

of the Coast Range. The Tsilhqot'in National Government represents the communities of Tl'etingox (Anaham), Tsi Del Del (Alexis Creek), Yunesit'in (Stone), ?Esdilagh (Alexandria), Xeni Gwet'in (Nemiah) and the Tl'esqox (Toosey Band).

In early 2009, a federal environmental review panel was appointed by then Minister of the Environment, the Honourable Jim Prentice, to conduct a review of a proposal by Vancouverbased Taseko Mines Limited to construct a massive open pit gold and copper mine in the heart of Tsilhqot'in territory.

The proposed mine was to be situated right next to Fish Lake ("Teztan Biny" in the Tsilhqot'in language), and the company planned to drain the trout-filled lake in order to create a place to dump its rock waste from the mining operation. Taseko had named the proposal the

### Prosperity Mine.

At that point the Tsilhqot'in had already been resisting the Prosperity Mine proposal for twenty years, and now that the federal review of the project



Photo: Sockeye salmon (Wayne Lynch).

had finally started, they reached out to potential friends and allies for help and support. Taseko's proposal to drain Fish Lake began to cause a backlash of opposition. As people from all over the country heard about the mining company's plan—and the Tsilhqot'in Nation's determination to protect their territory—a groundswell of public support spread across Canada. People from all walks of life respected and agreed with the Tsilhqot'in's principled stand.

Thankfully, the proposed Prosperity Mine was turned down in late 2010 by Minister Prentice, who said at the time that, "[The environmental review report] was scathing in its comments about the impact on the environment. It was, I would say, probably the most



condemning report that I've seen."

But in a shocking turn of events, within three months of being turned down Taseko Mines Limited came back with a modified mine proposal, which they called the **New Prosperity Mine.** Then in November 2011, the new federal Environment Minister, the Honourable Peter Kent, allowed for a second federal environmental review of the failed and reworked mine proposal.

Now the fight is on to save Fish Lake—this time from the proposed New Prosperity Mine.

This is a fight we need to win. Read on to learn how you can join in

and help out!

## THE NEW PROSPERITY OF TASEKO MINES LIMITED

he so-called New Prosperity proposed mine project is just as destructive to the Fish Lake region as the rejected Prosperity mine project. In fact, some say the new plan is even worse than the old one.

It is true that the new plan does not aim to drain Fish Lake and fill it with waste rock in the way that the old plan did. But the new plan appears destined to harm Fish Lake one way or another.

Taseko's New Prosperity mine proposal now aims to excavate an open pit mine, which would be up to 1.6 kilometres across and over half a kilometre deep, just downstream from the outflow of Fish Lake. According to the federal review panel on the first proposal, "If expansion of the open pit were to occur in the future to maximize the extraction of the resource, the open pit would encroach on and eliminate Teztan Biny (Fish Lake) even if attempts were made to preserve it."2

The new proposal claims the

ore, it's easy to see why the Tsilhqot'in would be concerned. For a couple of decades at least, Fish Lake would continue to exist. Tailings and potentially acid-producing rock would be stored underwater in a tailings pond four kilometres long, constructed just two kilometres upstream from Fish Lake.

The tailings pond would require long-term maintenance. A huge deposit of waste rock, tailings and impounded water would cover much of Fish Lake's upstream catchment area, including Little Fish Lake and surrounding feeder streams and wetlands. This catchment area now supplies much of the water that flows into Fish Lake and a great deal of the trout spawning habitat that provides the watershed with fish.

Because so much of its headwaters would be cut off by the tailings pond, Fish Lake would need pumps to recycle its outflow water, much like a backyard goldfish pond.

the future, but given the position of the

Here's what Taseko's project description has to say about the loss of spawning habitat that will occur if the New Prosperity Mine is built:

PROSPERITY

eautiful Fish Lake (Teztan Biny)

currently holds about 85,000

rainbow trout, making it one of BC's

most outstanding fishing lakes.3

"Currently a spawning population of approximately 15,000 fish use an available 12,000 square metres of spawning habitat. It would be reasonable to expect that the 2,240 square metres of available spawning habitat retained by the project design will be sufficient for a spawning population of approximately 1,400 spawning pairs. A spawning population of 1,400 pairs is expected to exceed the minimum requirements needed to maintain a Minimum Viable Population or a population capable of sustaining itself."4

One of the things that makes Fish Lake special is its abundance of fish. With such a dramatic loss

of habitat, it's hard to believe that the lake would be anything but a shadow of its former self. The New Prosperity Mine project—with its pipes, pumps and tailings pond—would turn Fish Lake into a lake on life support.




Photo top: Cleaning fresh caught salmon, Tsilhqot'in

above: Super salmon! The Chilko population of sockeye salmon must travel more than 650 kilometres upstream and gain one kilometre of elevation to get to Chilko Lake in Tsilhqot'in territory, where they spawn (Gary Fiegehen).

### ACID MINE DRAINAGE: **NIGHTMARE WAITING** HAPPEN

pen-pit mining involves the excavation of large amounts of waste rock in order to extract the desired mineral ore. The ore is then crushed into finely ground tailings for processing, using various chemicals and separating processes to extract the final product.

After being removed, the waste rock—which often contains acidgenerating sulphides, heavy metals, and other contaminants—is usually stored above ground in large, freedraining piles. This waste rock, and the exposed bedrock walls from which it is excavated, is the source of most of the heavy metals pollution caused by mining in British Columbia.

If improperly secured, contaminants in mine waste can leach out into surface and groundwater causing serious pollution that can last for many generations.

The first and best line of defence against acid mine drainage is to prevent the potentially acid-generating material from mixing with open air. With existing technology, acid mine

drainage is virtually impossible to stop, once the reactions begin. Affected communities are then faced with the long-term, high cost of treating mine drainage water, effluent discharge, and the disposal of treatment sludge—all of it deadly to fish.5

The most reliable strategy for preventing acid mine drainage is to submerge the waste rock or tailings under water to prevent exposure to oxygen. While this is an effective strategy that has been shown to work in the recent past, its success depends on keeping the water cover and dam structures intact...forever.

Forever is a long time to keep a nightmare bottled up.



Photo: Fish preparation camp, Tsilhqot'in

Limited. The proposed mine, "Prosperity Mine", would completely destroy Fish Lake. This lake sustains an estimated 85.000 rainbow trout. **2009** – Both the governments of BC and Canada commence environmental assessments of the proposed mine project.

will always be our country..."6

CHRONOLOGY

**2010** – The Tsilhqot'in National Government opposes the proposed Prosperity Mine, citing the excessive damage it would do to their territory. The government of BC eventually gives the project their go-ahead, but the government of Canada rejects it noting that the federal review panel's report was one of the most "scathing" ever written. Soon after being turned down, Taseko presents a revised mine plan to the

**1793** – Alexander Mackenzie leads an expedition that spans the Tsilhqot'in Nation's

country, achieving the first recorded crossing of North America. This is the first time

the Tsilhqot'in have ever seen people from Canada in their country. While a guest of

**1864** – The relationship between the Tsilhqot'in and the newcomers changes

considerably. Gold had been discovered to the east and a smallpox epidemic brought

on by the newcomers had swept the land, killing many Tsilhqot'in people. War breaks

out when a road crew attempts to force a passage to the gold fields in Barkerville,

**1960s** – A gold and copper ore body is discovered at Fish Lake, in the heart of

1998 – The Tsilhqot'in issue a Declaration of Sovereignty which states in part: "From

the Fraser River to the Coastal Mountains and from the territory of the Stl'atl'imx Nation

to the territory of the Carrier Nations is Tsilhqot'in Nen (Chilcotin country). The heart of

our country is the Tsilhqox (the Chilcotin River) and its tributary lakes and streams. This

has been the territory of the Tsilhqot'in Nation for longer than any man can say and it

**2007** – An application for mine development is submitted by Taseko Mines

the Tsilhqot'in, Mackenzie and his crew are fed a dinner of fish.

causing road plans to be permanently abandoned.

**1993** – Intense evaluation of the ore body begins.

**2011** – Shockingly, the company is granted another federal environmental assessment on its revised mine plan.

**2012** – The federal government appoints a panel to oversee the project's environmental assessment process. Several Tsilhqot'in Chiefs travel to Geneva to present a report to the United Nations about violations of their Indigenous rights.

The Tsilhqot'in will continue to call on both the BC and federal governments to uphold their fiduciary duties to protect our rights and title, which means protecting Teztan Biny and [Little Fish Lake] from this dangerous proposal. We are also calling on the reform of BC's outdated mining laws to be compliant with the standards found in the United Nations Declaration on the Rights of Indigenous Peoples, and which result in bad projects being forced upon us without our consent."

-Marilyn Baptiste, Chief, Xeni Gwet'in

The Tsilhqot'in are prepared to go to the international level to protect our Nation's rights and title. In the case of the rebid Prosperity Mine proposal, we feel that we've nearly exhausted every possible avenue to resolve this at the local level, though we will continue to take our fight to the new federal Panel review."

-Chief Joe Alphonse, Chair of the Tsilhqot'in National Government

Statements on the report to the UN Committee on the Elimination of Racial Discrimination (CERD) 80th Session, Feb. 2012

# POLLUTION - THE GIFT

The Tsolum River on Vancouver Island three years. They pulled out completely historically provided abundant runs of coho, pink and chum salmon, as well as cutthroat trout and big steelhead. Eventually, decades of logging and gravel mining began to take their toll. The river was already suffering when in 1964, the Mt. Washington Copper Company set up in the upper Tsolum watershed. The company began a small open-pit copper mine near the Tsolum River, which they ran for just

in 1966. By 1985, the Tsolum River was pretty much dead. The fisheries had declined by 90 per cent.7 The cause? Acid mine drainage from the long-gone company's abandoned mine. Taxpayers have now pumped \$4.5 million dollars into the Tsolum in a desperate fight to bring it back to life.8 The fish have finally started to return, but hundreds of years from now citizens will still be wrestling with the mine's toxic legacy.



Photo left: Chief Marilyn Baptiste speaks at a Vancouver rally against Taseko's original Prosperity Mine proposal (Joe Foy), top right: Mule deer fawn (Wayne Lynch), right: Wildflowers

Taseko says: "From an environmental perspective, New Prosperity is a better plan... Fish Lake will now be preserved rather than eliminated as would have been the case under the old plan." 1

We say: Taseko's own words during the original Prosperity hearings say it best.

Developing Prosperity means draining Fish Lake. We wish it were otherwise. We searched hard for a different way. A way to retain the lake and have the mine. But there is no viable alternative. The lake and the deposit sit side by side. It is not possible to have one without the loss of the other."

-Brian Battison, V.P. Corporate Affairs, Taseko Mines Ltd. CEAA Review Panel Hearings, Mar. 22, 2010

What happens to the water quality in Fish Lake, if you try and preserve that body of water with the tailings facility right up against it, is that over time the water quality in Fish Lake will become equivalent to the water quality in the pore water of the tailings facility, particularly when it's close." -Scott Jones, V.P. Engineering, Taseko Mines Ltd.

Panel Hearing Transcript, CEAA Reg. Doc#2253 v.29 p. 5450

### Proposed New Prosperity mine potential maximum disturbance area Proposed New Prosperity mine powerline Existing major powerlines Highways Some major roads First Nations reserve lands BC parks & protected areas Fish Creek watershed Quesnel Fish 20 40 km ?Esdilagh (Alexandria) Proposed New Prosperity mine powerline Proposed New Prosperity mine tailings & reclaim pipelines Proposed New Prosperity mine access roads (Alexis Creek) Williams Lake Alexis xisting major roads Tl'etingox-t'in xisting inajor roads roposed New Prosperity mine potential maximum disturbance are roposed New Prosperity mine 500m wide powerline corridor roposed New Prosperity mine pon-acid producing waste rock piles roposed New Prosperity mine non-acid producing waste rock piles roposed New Prosperity mine or estockpile Chilcotin River Hanceville Tl'esgox (Toosey) osed New Prosperity mine processing plant site osed New Prosperity mine potential acid producing tailings are Proposed New Prosperity mine tailings pond Proposed New Prosperity mine impoundment dams 100 Mile Ancient forest (>250 years old) Fish Creek watershed Gang Dog Creek Ranch• Xe<mark>ni G</mark>wet'in British Columbia Provincial Gold Vancouver,

### NOTHING SACRED ANY MORE?

n November 2011, the president and CEO of Taseko Mines asked the federal Ministry of the Environment not to give Aboriginal interests special consideration at the upcoming federal environmental review panel for the company's New Prosperity Mine project.



In a letter, Taseko's Russell Hallbauer made several suggestions, including:

- Not appointing an Aboriginal member to the Canadian **Environmental Assessment Agency** review panel.
- Not starting hearings with drumming or Aboriginal prayer ceremonies, something Taseko says is inappropriate.
- Not considering spirituality of a place as an Aboriginal right.°

We disagree. The spiritual importance of the area to the Tsilhqot'in cannot be ignored.

# SOME THINGS CAN'T BE

ere's what the federal Environmental Review Panel had to say about Taseko Mines Limited's original Prosperity Mine proposal:

"The Panel concludes that the Project would result in significant adverse environmental effects on fish and fish habitat, on navigation, on the current use of lands and resources for traditional purposes by First Nations and on cultural heritage, and on certain potential or established Aboriginal rights or title. The Panel also concludes that the Project, in combination with past, present and

reasonably foreseeable future projects would result in a significant adverse cumulative effect on grizzly bears in the South Chilcotin region and on fish and fish habitat."

The panel provided recommendations in order to mitigate potential environmental effects. However, their recommendations came with a warning:

"The Panel believes that these recommendations would not eliminate or accommodate the significant loss First Nations would experience as a result of the Project."10






Photo top left: Drying fish (Gary Fiegehen), top: Fish Lake (Lee-Anne Stack), above: Grand Chief Stewart Phillip, Union of BC Indian Chiefs in Williams Lake protest march against Taseko's New Prosperity Mine (Andy Miller), left: Grizzly (John E Marriott), far left: Horseback riding in Tsilhqot'in country (Gary Fiegehen).

STAY UP-TO-DATE ON THE CANADIAN ENVIRONMENTAL ASSESSMENT AGENCY'S NEW PROSPERITY MINE REVIEW PROCESS. Go To: www.ceaa-acee.gc.ca (Ref. # 11-05-63928)

# TAKE ACTION

This is your chance to help protect Fish Lake and the surrounding creeks and lakes in Tsilhqot'in Nation territory from Taseko's proposed New Prosperity Mine. Our leaders need to honour the wishes of the Tsilhqot'in people and thousands of Canadians from coast to coast who want this potential environmental and human rights disaster to be halted.

WRITE NOW and ask Canada's Environment Minister to **put an end to the New Prosperity Mine** proposal, once and for all.

### **Contact information:**

The Honourable Peter Kent, Minister of the Environment **401 Confederation Building House of Commons** Ottawa, Ontario, K1A 0A6

**613-992-0253** 

**613-992-0887** 

☐ \$100

□ Other \$

@ kentp@parl.gc.ca

### STANDING UP FOR FISH LAKE

Tsilhqot'in National Government - tsilhqotin. ca/abouttng.htm Friends of the Nemaiah Valley - fonv.ca Protect Fish Lake - Teztan Biny -<u>protectfishlake.ca</u> R.A.V.E.N. Trust - raventrust.com MiningWatch Canada - miningwatch.ca Council of Canadians - canadians.org/water/ issues/TIAs/teztan-biny.html Sierra Club Canada - sierraclub.ca Union of BC Indian Chiefs - ubcic.bc.ca

### CITATIONS

- www.reuters.com/article/2010/11/02/taseko-idAFN0215397320101102 www.ceaa.gc.ca/050/documents/46911/46911E.pdf (p.
- 39-30)

  3 www.protectfishlake.ca/media/fishlake-fact-sheet.pdf

  4 www.newprosperityproject.ca/wp-content/themes/prosperity/images/project-description.pdf

  5 http://dwb4.unl.edu/Chem/CHEM869R/
  CHEM869RI.insk/emcbc.miningwatch.org/emcbc/

- library/amd\_water.htm

  www.tsilhqotin.ca/pdfs/Administration/98DeclarationSovereignty.pdf

  www.tscolumriver.org/84/7960\_98-4-SUB-E.pdf

  www.tsolumriver.org

  http://bit.ly/IUh/3Q

- owww.fonv.ca/media/pdfs/CEAA\_Summary.pdf
- newprosperityproject.ca/is-new-prosperity-better the-environment-than-the-original-prosperity-pla

# WildernessCommittee.org • 1-800-661-WILD (9453)

Enclosed is:  $\square$  \$25

Fed. reg. charity #11929-3009-RR0001

### I WANT TO HELP SAVE FISH LAKE... AGAIN!

\$50



And return to the: Wilderness Committee P.O. Box 2205. Station Terminal

call
(604) 683-8220 in the Lower Mainland
1-800-661-9453 toll-free

elsewhere in Canada

Vancouver, BC, V6B 3W2

☐ \$52 Family	Membership ☐ \$35	5 Individual Membershi	p
NAME		PHONE	
ADDRESS		CITY	
PROVINCE	POSTAL CODE	EMAIL	

The Wilderness Committee is Canada's largest membership-based wilderness preservation organization.

I want to become a member! Enclosed is my annual fee for a:

### CREDITS

Writing: Joe Foy.

Editing: Alexis Stoymenoff, Matthew Sasaki. Graphic Design and Layout: Perry Sky Jack. Mapping: Geoff Senichenko.

Wilderness Committee, Vol. 31, No. 6, 2012.

Canadian Mail Product Sales Agreement No. 0900567. Posted in Vancouver for free distribution. Printed in Canada on. recycled newsprint with vegetable-based inks.

Press Run 30,000 © Wilderness Committee 2012 All rights reserved. Written material may be used without permission when credit is given.

Published by

Wilderness Committee — National Office

PO Box 2205 Station Terminal Vancouver BC V6B 3W2

T: 604-683-8220, or 1-800-661-9453, F: 604-683-8229





